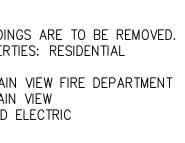


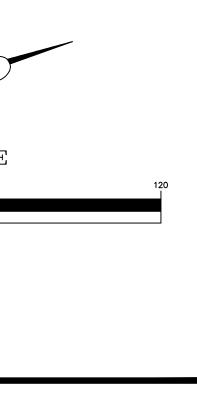
END AND ABBREVIATIONS:	VESTING TENTATIVE MAP
DISTINCTIVE BORDER LINE	3 LOT SUBDIVISION FOR CONDOMINUM PURPOS
	8 CONDOMINIUM UNITS ON A COMMON LOT (LOT 1) REMAINDER LOT (LOT A) AND LOT B TO BE DEDICATED TO THE CITY OF M
PROPOSED LOT LINES	CONSISTING OF ONE (1) SHEET
PROPOSED UNIT LINES/ YARD FOR EXCLUSIVE USE	186 E. MIDDLEFIELD RD.,
	MOUNTAIN VIEW, CA 94043
·· ·· LINE OF COMMON UNDERGROUND PARKING	APN: 160-19-131
OTHER LOTS PROPERTY LINE	BEING A PORTION OF LOT 139 AS SHOWN UPON THAT CERTAIN MAP ENT HAMWOOD" IN THE OFFICE OF THE RECORDER OF THE COUNTY OF SAN

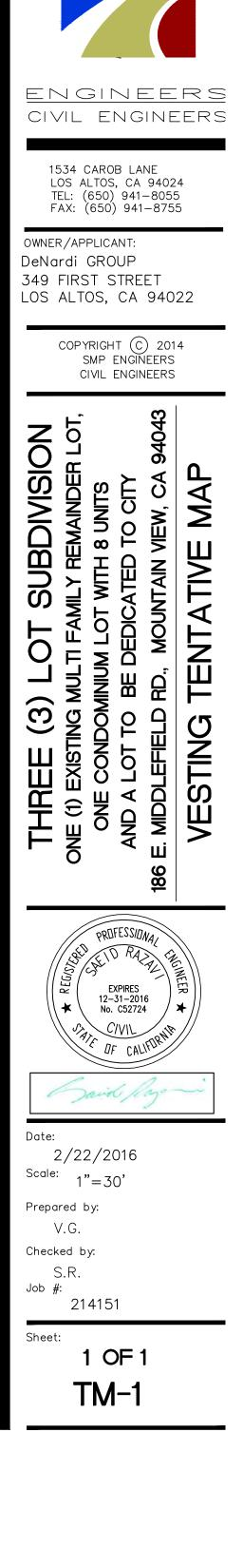
SES MOUNTAIN VIEW

TITLED "MAP OF TA CLARA,

REA (ACRES)	
0.51	
0.34	
0.09	
0.94	







SMP